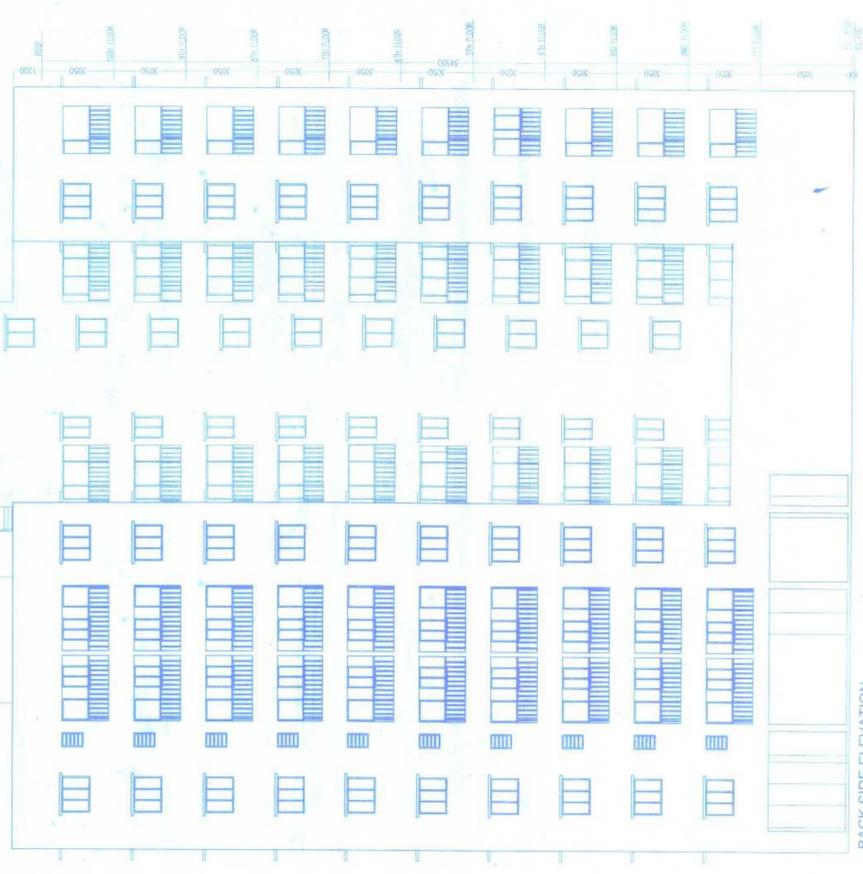
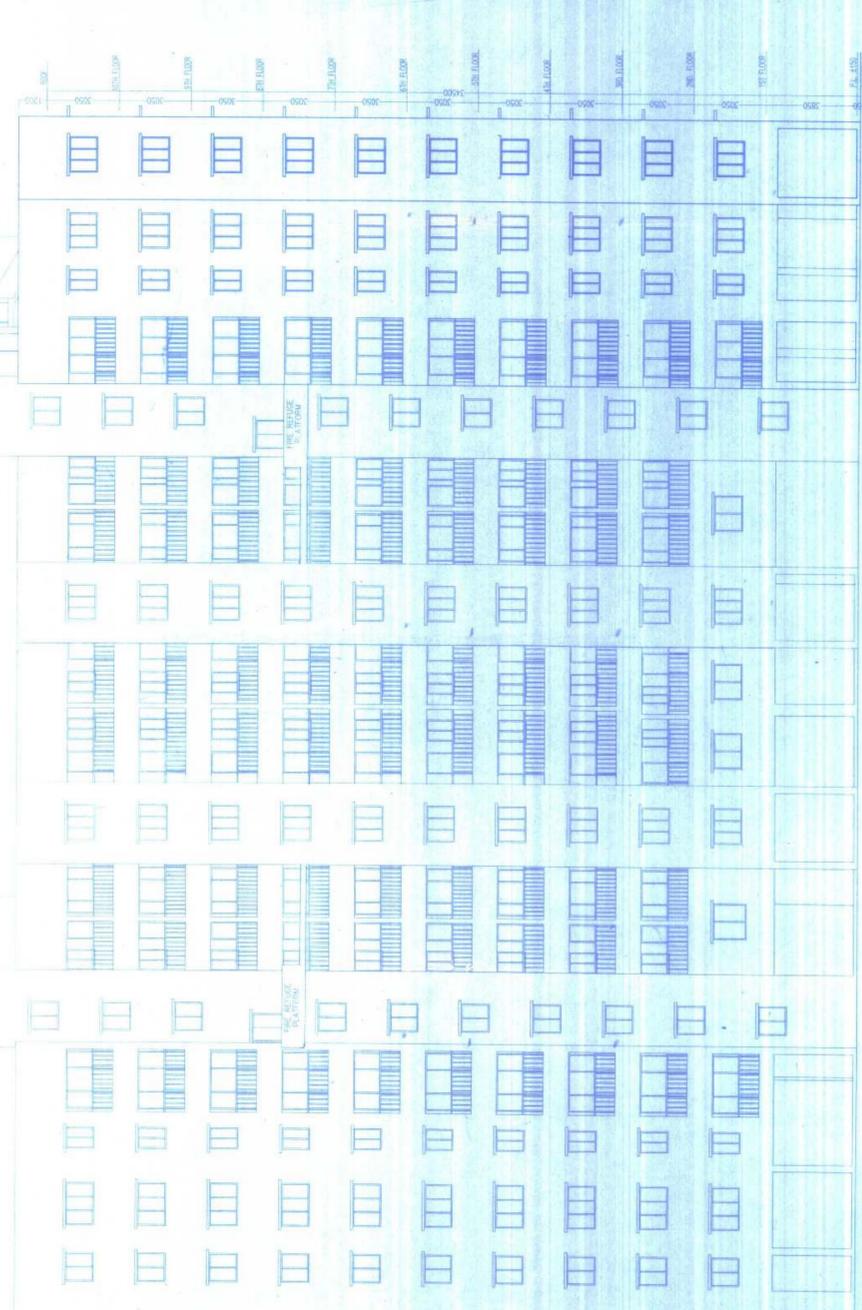



BACK SIDE ELEVATION
SCALE - 1:100



LEFT SIDE ELEVATION
SCALE - 1:100



RIGHT SIDE ELEVATION
SCALE - 1:100



FRONT SIDE ELEVATION
SCALE - 1:100

PROJECT: REVISED B-G-X & G-IV STORED RESIDENTIAL BUILDING
 PLAN AT R.S. & L.D. NO. 17, 18, 19, 20, 21, 22, 23, 24, 25, 26, 27, 28, 29, 30, 31, 32, 33, 34, 35, 36, 37, 38, 39, 40, 41, 42, 43, 44, 45, 46, 47, 48, 49, 50, 51, 52, 53, 54, 55, 56, 57, 58, 59, 60, 61, 62, 63, 64, 65, 66, 67, 68, 69, 70, 71, 72, 73, 74, 75, 76, 77, 78, 79, 80, 81, 82, 83, 84, 85, 86, 87, 88, 89, 90, 91, 92, 93, 94, 95, 96, 97, 98, 99, 100, 101, 102, 103, 104, 105, 106, 107, 108, 109, 110, 111, 112, 113, 114, 115, 116, 117, 118, 119, 120, 121, 122, 123, 124, 125, 126, 127, 128, 129, 130, 131, 132, 133, 134, 135, 136, 137, 138, 139, 140, 141, 142, 143, 144, 145, 146, 147, 148, 149, 150, 151, 152, 153, 154, 155, 156, 157, 158, 159, 160, 161, 162, 163, 164, 165, 166, 167, 168, 169, 170, 171, 172, 173, 174, 175, 176, 177, 178, 179, 180, 181, 182, 183, 184, 185, 186, 187, 188, 189, 190, 191, 192, 193, 194, 195, 196, 197, 198, 199, 200, 201, 202, 203, 204, 205, 206, 207, 208, 209, 210, 211, 212, 213, 214, 215, 216, 217, 218, 219, 220, 221, 222, 223, 224, 225, 226, 227, 228, 229, 230, 231, 232, 233, 234, 235, 236, 237, 238, 239, 240, 241, 242, 243, 244, 245, 246, 247, 248, 249, 250, 251, 252, 253, 254, 255, 256, 257, 258, 259, 260, 261, 262, 263, 264, 265, 266, 267, 268, 269, 270, 271, 272, 273, 274, 275, 276, 277, 278, 279, 280, 281, 282, 283, 284, 285, 286, 287, 288, 289, 290, 291, 292, 293, 294, 295, 296, 297, 298, 299, 300, 301, 302, 303, 304, 305, 306, 307, 308, 309, 310, 311, 312, 313, 314, 315, 316, 317, 318, 319, 320, 321, 322, 323, 324, 325, 326, 327, 328, 329, 330, 331, 332, 333, 334, 335, 336, 337, 338, 339, 340, 341, 342, 343, 344, 345, 346, 347, 348, 349, 350, 351, 352, 353, 354, 355, 356, 357, 358, 359, 360, 361, 362, 363, 364, 365, 366, 367, 368, 369, 370, 371, 372, 373, 374, 375, 376, 377, 378, 379, 380, 381, 382, 383, 384, 385, 386, 387, 388, 389, 390, 391, 392, 393, 394, 395, 396, 397, 398, 399, 400, 401, 402, 403, 404, 405, 406, 407, 408, 409, 410, 411, 412, 413, 414, 415, 416, 417, 418, 419, 420, 421, 422, 423, 424, 425, 426, 427, 428, 429, 430, 431, 432, 433, 434, 435, 436, 437, 438, 439, 440, 441, 442, 443, 444, 445, 446, 447, 448, 449, 450, 451, 452, 453, 454, 455, 456, 457, 458, 459, 460, 461, 462, 463, 464, 465, 466, 467, 468, 469, 470, 471, 472, 473, 474, 475, 476, 477, 478, 479, 480, 481, 482, 483, 484, 485, 486, 487, 488, 489, 490, 491, 492, 493, 494, 495, 496, 497, 498, 499, 500, 501, 502, 503, 504, 505, 506, 507, 508, 509, 510, 511, 512, 513, 514, 515, 516, 517, 518, 519, 520, 521, 522, 523, 524, 525, 526, 527, 528, 529, 530, 531, 532, 533, 534, 535, 536, 537, 538, 539, 540, 541, 542, 543, 544, 545, 546, 547, 548, 549, 550, 551, 552, 553, 554, 555, 556, 557, 558, 559, 560, 561, 562, 563, 564, 565, 566, 567, 568, 569, 570, 571, 572, 573, 574, 575, 576, 577, 578, 579, 580, 581, 582, 583, 584, 585, 586, 587, 588, 589, 590, 591, 592, 593, 594, 595, 596, 597, 598, 599, 600, 601, 602, 603, 604, 605, 606, 607, 608, 609, 610, 611, 612, 613, 614, 615, 616, 617, 618, 619, 620, 621, 622, 623, 624, 625, 626, 627, 628, 629, 630, 631, 632, 633, 634, 635, 636, 637, 638, 639, 640, 641, 642, 643, 644, 645, 646, 647, 648, 649, 650, 651, 652, 653, 654, 655, 656, 657, 658, 659, 660, 661, 662, 663, 664, 665, 666, 667, 668, 669, 670, 671, 672, 673, 674, 675, 676, 677, 678, 679, 680, 681, 682, 683, 684, 685, 686, 687, 688, 689, 690, 691, 692, 693, 694, 695, 696, 697, 698, 699, 700, 701, 702, 703, 704, 705, 706, 707, 708, 709, 710, 711, 712, 713, 714, 715, 716, 717, 718, 719, 720, 721, 722, 723, 724, 725, 726, 727, 728, 729, 730, 731, 732, 733, 734, 735, 736, 737, 738, 739, 740, 741, 742, 743, 744, 745, 746, 747, 748, 749, 750, 751, 752, 753, 754, 755, 756, 757, 758, 759, 760, 761, 762, 763, 764, 765, 766, 767, 768, 769, 770, 771, 772, 773, 774, 775, 776, 777, 778, 779, 780, 781, 782, 783, 784, 785, 786, 787, 788, 789, 790, 791, 792, 793, 794, 795, 796, 797, 798, 799, 800, 801, 802, 803, 804, 805, 806, 807, 808, 809, 810, 811, 812, 813, 814, 815, 816, 817, 818, 819, 820, 821, 822, 823, 824, 825, 826, 827, 828, 829, 830, 831, 832, 833, 834, 835, 836, 837, 838, 839, 840, 841, 842, 843, 844, 845, 846, 847, 848, 849, 850, 851, 852, 853, 854, 855, 856, 857, 858, 859, 860, 861, 862, 863, 864, 865, 866, 867, 868, 869, 870, 871, 872, 873, 874, 875, 876, 877, 878, 879, 880, 881, 882, 883, 884, 885, 886, 887, 888, 889, 890, 891, 892, 893, 894, 895, 896, 897, 898, 899, 900, 901, 902, 903, 904, 905, 906, 907, 908, 909, 910, 911, 912, 913, 914, 915, 916, 917, 918, 919, 920, 921, 922, 923, 924, 925, 926, 927, 928, 929, 930, 931, 932, 933, 934, 935, 936, 937, 938, 939, 940, 941, 942, 943, 944, 945, 946, 947, 948, 949, 950, 951, 952, 953, 954, 955, 956, 957, 958, 959, 960, 961, 962, 963, 964, 965, 966, 967, 968, 969, 970, 971, 972, 973, 974, 975, 976, 977, 978, 979, 980, 981, 982, 983, 984, 985, 986, 987, 988, 989, 990, 991, 992, 993, 994, 995, 996, 997, 998, 999, 1000.

OWNER: M. MANJUNATH PRASAD
 8, MANDARAKAM PRASAD
 4, ANABAKAM MANDAL
 5, SRIRANGAPET TALUK
 6, SRIRANGAPET DISTRICT
 7, MANDARAKAM PRASAD
 8, MANDARAKAM PRASAD
 9, MANDARAKAM PRASAD
 10, MANDARAKAM PRASAD
 11, MANDARAKAM PRASAD
 12, MANDARAKAM PRASAD
 13, MANDARAKAM PRASAD
 14, MANDARAKAM PRASAD
 15, MANDARAKAM PRASAD
 16, MANDARAKAM PRASAD
 17, MANDARAKAM PRASAD
 18, MANDARAKAM PRASAD
 19, MANDARAKAM PRASAD
 20, MANDARAKAM PRASAD
 21, MANDARAKAM PRASAD
 22, MANDARAKAM PRASAD
 23, MANDARAKAM PRASAD
 24, MANDARAKAM PRASAD
 25, MANDARAKAM PRASAD
 26, MANDARAKAM PRASAD
 27, MANDARAKAM PRASAD
 28, MANDARAKAM PRASAD
 29, MANDARAKAM PRASAD
 30, MANDARAKAM PRASAD
 31, MANDARAKAM PRASAD
 32, MANDARAKAM PRASAD
 33, MANDARAKAM PRASAD
 34, MANDARAKAM PRASAD
 35, MANDARAKAM PRASAD
 36, MANDARAKAM PRASAD
 37, MANDARAKAM PRASAD
 38, MANDARAKAM PRASAD
 39, MANDARAKAM PRASAD
 40, MANDARAKAM PRASAD
 41, MANDARAKAM PRASAD
 42, MANDARAKAM PRASAD
 43, MANDARAKAM PRASAD
 44, MANDARAKAM PRASAD
 45, MANDARAKAM PRASAD
 46, MANDARAKAM PRASAD
 47, MANDARAKAM PRASAD
 48, MANDARAKAM PRASAD
 49, MANDARAKAM PRASAD
 50, MANDARAKAM PRASAD
 51, MANDARAKAM PRASAD
 52, MANDARAKAM PRASAD
 53, MANDARAKAM PRASAD
 54, MANDARAKAM PRASAD
 55, MANDARAKAM PRASAD
 56, MANDARAKAM PRASAD
 57, MANDARAKAM PRASAD
 58, MANDARAKAM PRASAD
 59, MANDARAKAM PRASAD
 60, MANDARAKAM PRASAD
 61, MANDARAKAM PRASAD
 62, MANDARAKAM PRASAD
 63, MANDARAKAM PRASAD
 64, MANDARAKAM PRASAD
 65, MANDARAKAM PRASAD
 66, MANDARAKAM PRASAD
 67, MANDARAKAM PRASAD
 68, MANDARAKAM PRASAD
 69, MANDARAKAM PRASAD
 70, MANDARAKAM PRASAD
 71, MANDARAKAM PRASAD
 72, MANDARAKAM PRASAD
 73, MANDARAKAM PRASAD
 74, MANDARAKAM PRASAD
 75, MANDARAKAM PRASAD
 76, MANDARAKAM PRASAD
 77, MANDARAKAM PRASAD
 78, MANDARAKAM PRASAD
 79, MANDARAKAM PRASAD
 80, MANDARAKAM PRASAD
 81, MANDARAKAM PRASAD
 82, MANDARAKAM PRASAD
 83, MANDARAKAM PRASAD
 84, MANDARAKAM PRASAD
 85, MANDARAKAM PRASAD
 86, MANDARAKAM PRASAD
 87, MANDARAKAM PRASAD
 88, MANDARAKAM PRASAD
 89, MANDARAKAM PRASAD
 90, MANDARAKAM PRASAD
 91, MANDARAKAM PRASAD
 92, MANDARAKAM PRASAD
 93, MANDARAKAM PRASAD
 94, MANDARAKAM PRASAD
 95, MANDARAKAM PRASAD
 96, MANDARAKAM PRASAD
 97, MANDARAKAM PRASAD
 98, MANDARAKAM PRASAD
 99, MANDARAKAM PRASAD
 100, MANDARAKAM PRASAD

TITLE: DRAWINGS FOR MUNICIPAL SANCTION
 BLOCK A & B -- AREA STATEMENT --
 BASEMENT = 1417.15 SQ.M = 15263 SQ.FT.
 GROUND FLOOR = 1046.42 SQ.M = 11284 SQ.FT.
 FIRST FLOOR = 1074.11 SQ.M = 11562 SQ.FT.
 SECOND FLOOR = 1074.11 SQ.M = 11562 SQ.FT.
 THIRD FLOOR = 1074.11 SQ.M = 11562 SQ.FT.
 FOURTH FLOOR = 1074.11 SQ.M = 11562 SQ.FT.
 FIFTH FLOOR = 1074.11 SQ.M = 11562 SQ.FT.
 SIXTH FLOOR = 1074.11 SQ.M = 11562 SQ.FT.
 SEVENTH FLOOR = 1074.11 SQ.M = 11562 SQ.FT.
 EIGHTH FLOOR = 1074.11 SQ.M = 11562 SQ.FT.
 NINTH FLOOR = 1074.11 SQ.M = 11562 SQ.FT.
 TENTH FLOOR = 1074.11 SQ.M = 11562 SQ.FT.
 TOTAL = 11537.92 SQ.M = 124911 SQ.FT.

DECLARATION: I, THE ARCHITECT, HEREBY CERTIFY THAT THE DRAWINGS AND SPECIFICATIONS ARE TRUE AND CORRECT AND TO THE BEST OF MY KNOWLEDGE AND BELIEF THEY COMPLY WITH ALL APPLICABLE LAWS, REGULATIONS AND STANDARDS. I AM NOT PROVIDING ANY WARRANTY OR GUARANTEE FOR THE ACCURACY OR COMPLETION OF THE PROJECT. THE CLIENT IS RESPONSIBLE FOR OBTAINING ALL NECESSARY PERMITS AND SANCTIONS FROM THE APPROPRIATE AUTHORITIES. I AM NOT PROVIDING ANY WARRANTY OR GUARANTEE FOR THE ACCURACY OR COMPLETION OF THE PROJECT. THE CLIENT IS RESPONSIBLE FOR OBTAINING ALL NECESSARY PERMITS AND SANCTIONS FROM THE APPROPRIATE AUTHORITIES.

NO.	TYPE	WIDTH	HEIGHT	AREA
01	W	1200	2100	2520
02	W	1200	2100	2520
03	W	1200	2100	2520
04	W	1200	2100	2520
05	W	1200	2100	2520
06	W	1200	2100	2520
07	W	1200	2100	2520
08	W	1200	2100	2520
09	W	1200	2100	2520
10	W	1200	2100	2520
11	W	1200	2100	2520
12	W	1200	2100	2520
13	W	1200	2100	2520
14	W	1200	2100	2520
15	W	1200	2100	2520
16	W	1200	2100	2520
17	W	1200	2100	2520
18	W	1200	2100	2520
19	W	1200	2100	2520
20	W	1200	2100	2520
21	W	1200	2100	2520
22	W	1200	2100	2520
23	W	1200	2100	2520
24	W	1200	2100	2520
25	W	1200	2100	2520
26	W	1200	2100	2520
27	W	1200	2100	2520
28	W	1200	2100	2520
29	W	1200	2100	2520
30	W	1200	2100	2520
31	W	1200	2100	2520
32	W	1200	2100	2520
33	W	1200	2100	2520
34	W	1200	2100	2520
35	W	1200	2100	2520
36	W	1200	2100	2520
37	W	1200	2100	2520
38	W	1200	2100	2520
39	W	1200	2100	2520
40	W	1200	2100	2520
41	W	1200	2100	2520
42	W	1200	2100	2520
43	W	1200	2100	2520
44	W	1200	2100	2520
45	W	1200	2100	2520
46	W	1200	2100	2520
47	W	1200	2100	2520
48	W	1200	2100	2520
49	W	1200	2100	2520
50	W	1200	2100	2520
51	W	1200	2100	2520
52	W	1200	2100	2520
53	W	1200	2100	2520
54	W	1200	2100	2520
55	W	1200	2100	2520
56	W	1200	2100	2520
57	W	1200	2100	2520
58	W	1200	2100	2520
59	W	1200	2100	2520
60	W	1200	2100	2520
61	W	1200	2100	2520
62	W	1200	2100	2520
63	W	1200	2100	2520
64	W	1200	2100	2520
65	W	1200	2100	2520
66	W	1200	2100	2520
67	W	1200	2100	2520
68	W	1200	2100	2520
69	W	1200	2100	2520
70	W	1200	2100	2520
71	W	1200	2100	2520
72	W	1200	2100	2520
73	W	1200	2100	2520
74	W	1200	2100	2520
75	W	1200	2100	2520
76	W	1200	2100	2520
77	W	1200	2100	2520
78	W	1200	2100	2520
79	W	1200	2100	2520
80	W	1200	2100	2520
81	W	1200	2100	2520
82	W	1200	2100	2520
83	W	1200	2100	2520
84	W	1200	2100	2520
85	W	1200	2100	2520
86	W	1200	2100	2520
87	W	1200	2100	2520
88				